


Centre City Business Park A Market Feasibility Analysis

November 9, 2018





NCGrowth is an EDA university center at UNC Chapel Hill that helps businesses and communities create good jobs and equitable opportunities through applied research and technical assistance.

www.ncgrowth.unc.edu





Centre City Business Park – Gillespie Street, Fayetteville, NC



AGENDA

Guiding Questions

Previous Studies

Recommendations





GUIDING QUESTIONS

- Are the existing plans for Centre City Business Park the highest and best use of the city-owned site in light of new downtown investment?
- How can this city-owned site best be leveraged for economic development of the surrounding neighborhoods?
- What gaps exist in the market that development on this site could fill?



PREVIOUS STUDIES

- Market Analysis of Hope VI Business Center | MKSK Thomas Point Associates, Inc.
- Deed Restrictions and Protective Covenants City Centre Business Park | City of Fayetteville
 Office of Economic & Business Development
- Project Briefing Sheet Old Wilmington Road HOPE VI Revitalization Project
- EE Smith House US Register of Deeds Application
- 2030 Growth Vision Plan Policies and Actions¹
- A Blueprint for Success: A Holistic Economic Development Strategy for Fayetteville and Cumberland County, NC
- Downtown Renaissance Plan Update
- ULI Technical Assistance Panel Downtown Fayetteville







Location of Centre City Business Park, Fayetteville, NC 0.25 0.75 1 Miles 0.5 Centre City Business Park @ OpenStreetMap (and) contributors, OC-BY-SA, USGS The National Map: National Boundaries Dataset, National Elevation Dataset, Geographic Names Information System, National Hydrography Dataset, National Land Cover Created by Charlie Mize Database, National Structures Dataset, and National Analyst, NCGrowth Transportation Dataset; U.S. Census Bureau - TIGER/Line; HERE Road Data. Data Refreshed July, 2017. July 11 2018

RECOMMENDATIONS



1. Develop Centre City Business Park as Flex Industrial Space

Evaluated Uses

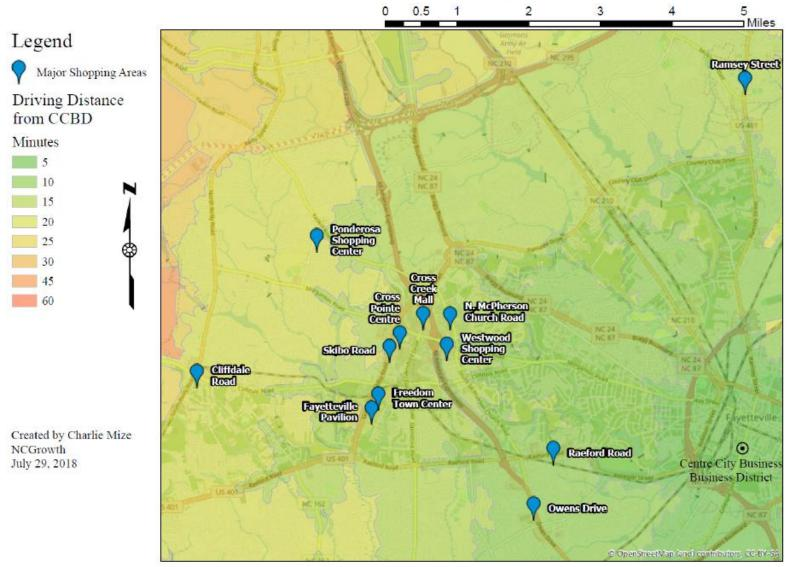
- 1. Commercial
- 2. Residential
- 3. Industrial





Commercial

Major Shopping Areas in Relation to Centre City Business District



Examined Market Surplus and Leakage



Residential



Examined City of Fayetteville Building Permits



Industrial



Available Square Footage by Ceiling Height	
Ceiling Height in Feet	Available SF
8'	38,593
10'	8,472
10' - 16' (variable height property)	14,000
12'	16,720
13'	80,500
14'	70,447
16'	203,536
18'	94,714
20'	35,847
22'	18,339
24'	484,960
26'	447,096
Total SF	1,513,224

Available Square Footage by Construction Year	
Construction Year	Available SF
2011 – present	30,516
2001-2010	35,020
1991-2000	371,400
1981-1990	16,720
1970-1980	672,410
Prior to 1969	373,158
Year Unknown	14,000
Total SF	1,513,224

Flex Space Benefits

- New construction
- Smaller floorplan
- Start-up Space
- Flexible Use & Market Adaptation



2. Adopt covenants to protect the integrity of the business park

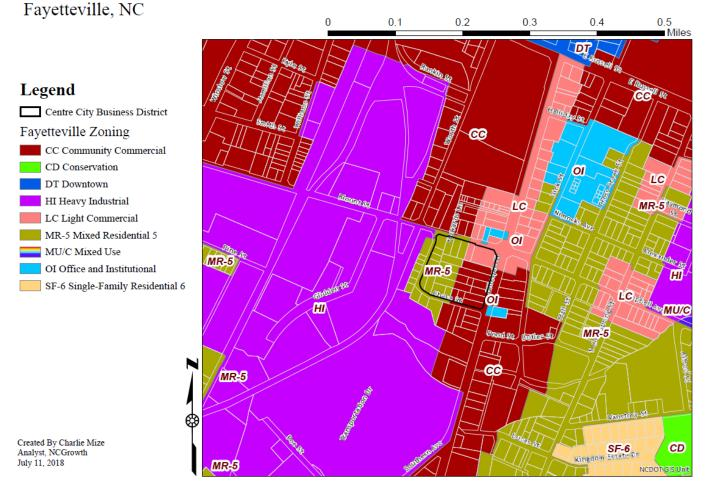


Protect Internal Investment



3. Rezone the property with the compatible zoning designation

Zoning in Vicinity of Centre City Business District





Reduce Risk for developer

4. Acquire additional adjacent properties to site

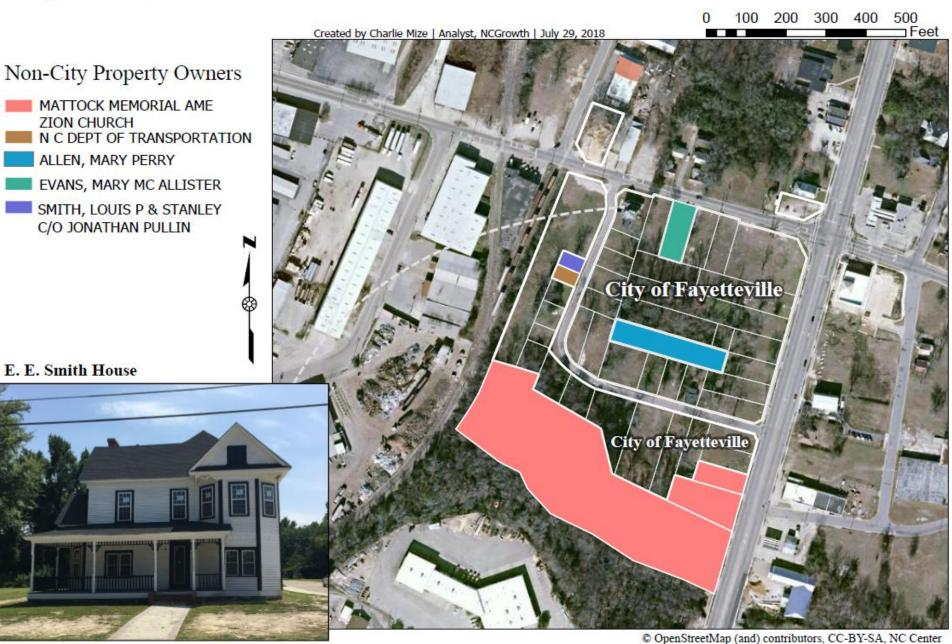


Right-of-refusal



Property Ownership at Centre City Business Park

Fayetteville, NC



5. Provide facade grants to Gillespie corridor businesses to make cosmetic improvements







6. Maintain and enrich the community connection to the historic EE Smith House





7. Actively explore programming opportunities with Fayetteville State University








8. Connect economic development, workforce development, and community development





Questions?








APPENDIX: PROJECT MAPS



Property Ownership at Centre City Business Park

Fayetteville, NC

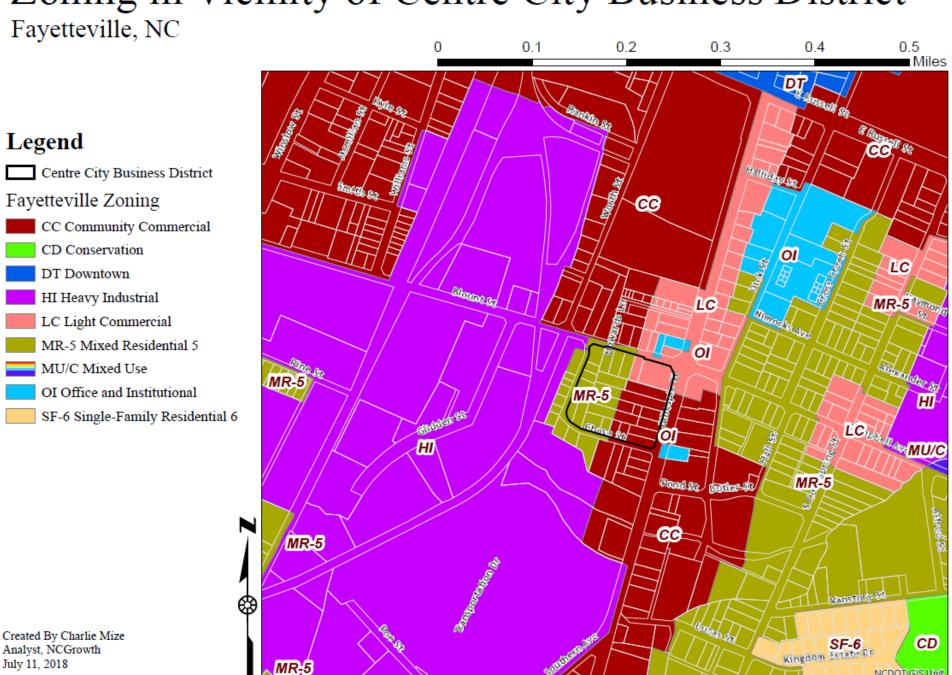


Location of Centre City Business Park, Fayetteville, NC 0.25 0.5 0.75 1 Miles Centre City Business Park © OpenStreetMap (and) contributors, CC-BY-SA, USGS The National Map: National Boundaries Dataset, National Elevation Dataset, Geographic Names Information System, National Hydrography Dataset, National Land Cover Created by Charlie Mize Database, National Structures Dataset, and National Analyst, NCGrowth Transportation Dataset; U.S. Census Bureau - TIGER/Line;

July 11 2018

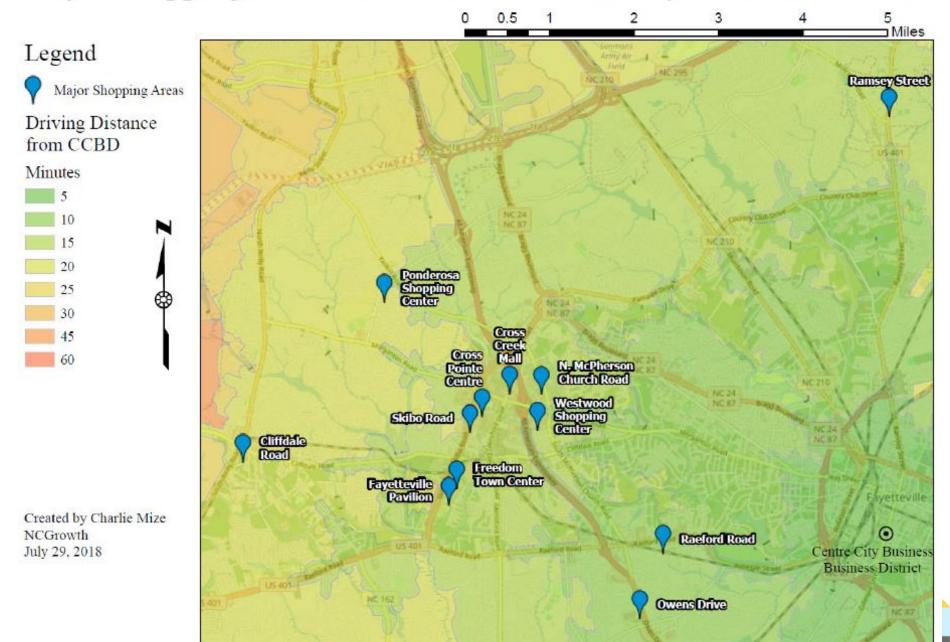
HERE Road Data. Data Refreshed July, 2017.

Zoning in Vicinity of Centre City Business District



NCDOT GIS Unit

Major Shopping Areas in Relation to Centre City Business District



OpenStreetMap (and) contributors, CC-BY-S